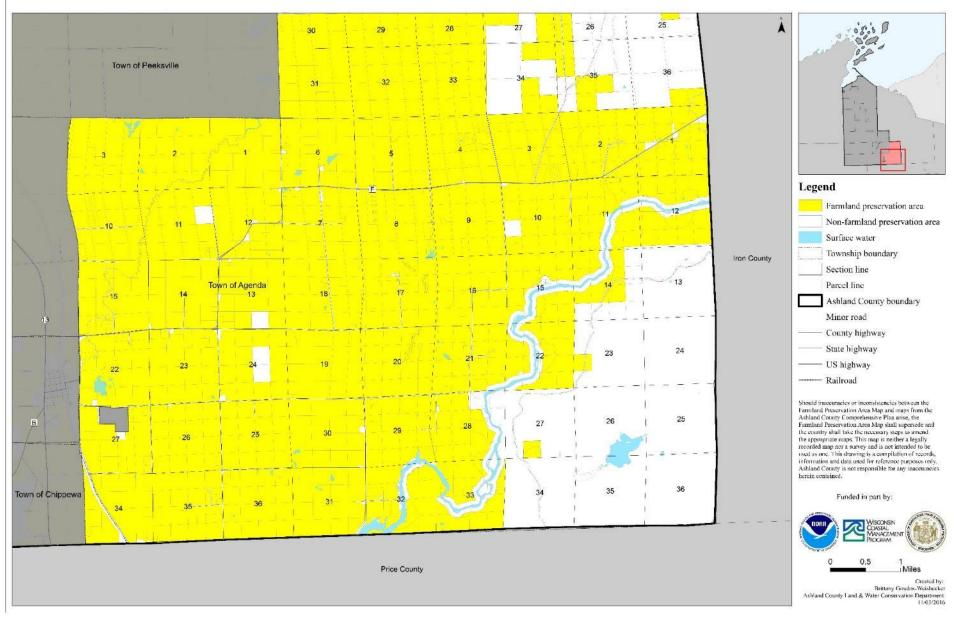
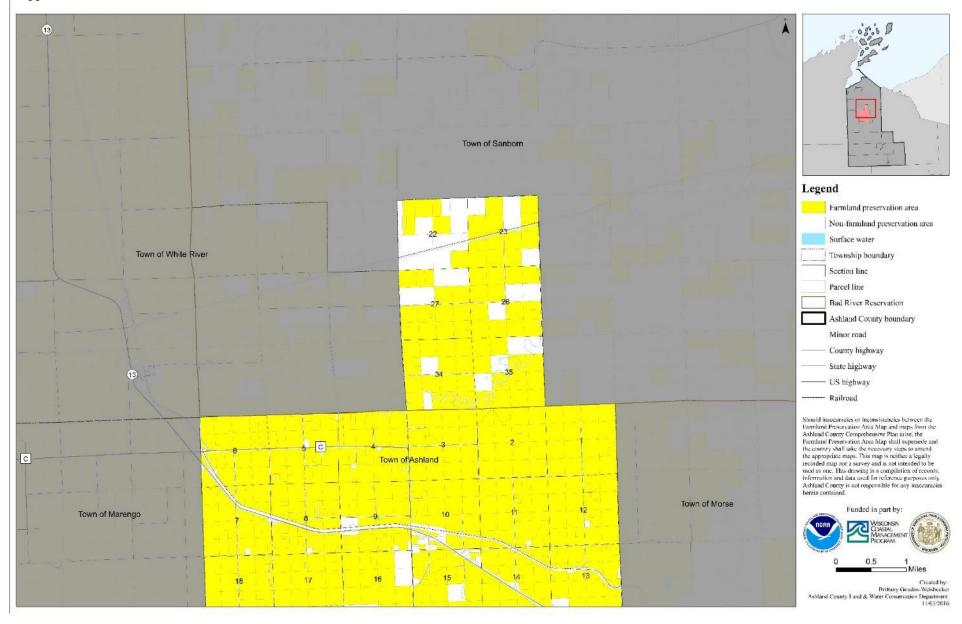
Appendix 3-H: Farmland Preservation Area – Town of Agenda (North) Iron County Town of Jacobs Legend 12 Farmland preservation area Non-farmland preservation area Surface water Township boundary Section line 16 17 Parcel line Ashland County boundary Minor road Town of Peeksville County highway 24 23 State highway — US highway Town of Agenda ----- Railroad Should inaceuracies or inconsistencies between the farmland Preservation Area Map and maps from the Ashland County Comprehensive Plan arise, the Farmland Preservation Area Map shall superside and the country shall take the necessary steps to amend the appropriate maps. This map is neither a legally recorded map nor a survey and is not intended to be used as one. This drawing is a complation of records, information and data used for reference purposes only. Ashland Country is not responsible for any inaccuracies berein contained. Funded in part by: Created by: Brittany Goudos-Weisbecker Ashland County I and & Water Conservation Department 11/03/2016

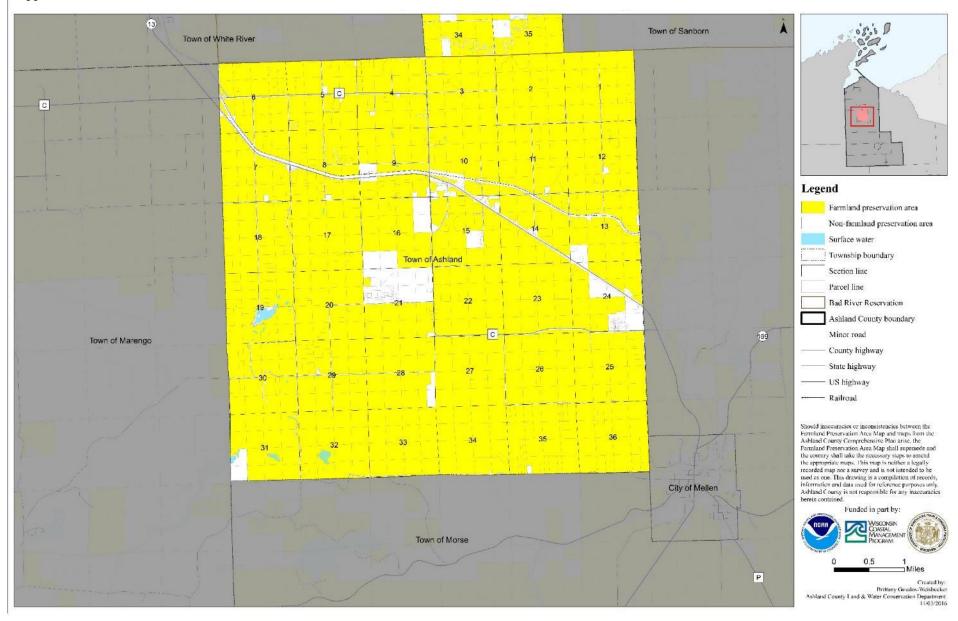
Appendix 3-H: Farmland Preservation Area – Town of Agenda (South)



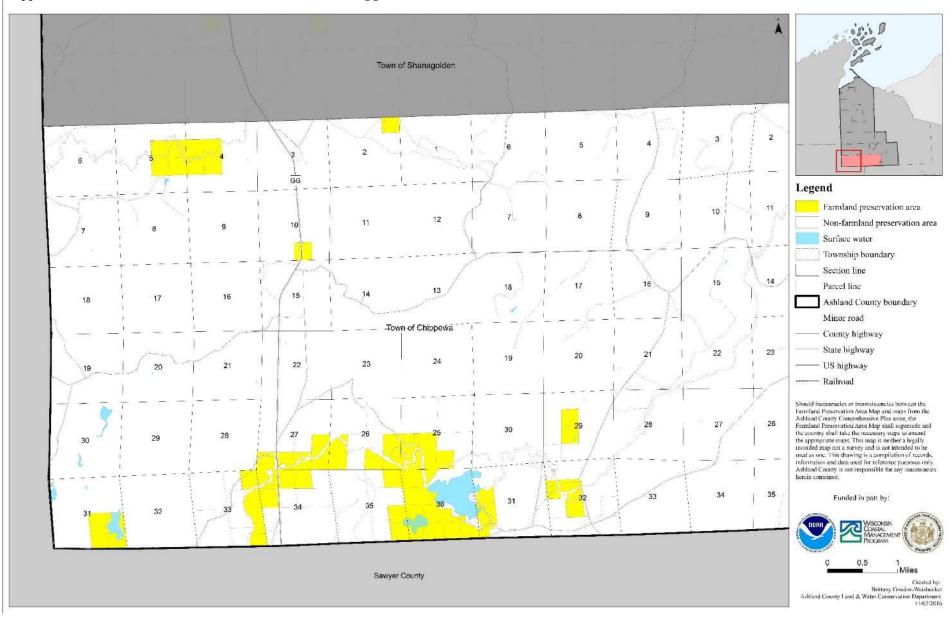
Appendix 3-H: Farmland Preservation Area – Town of Ashland (North)



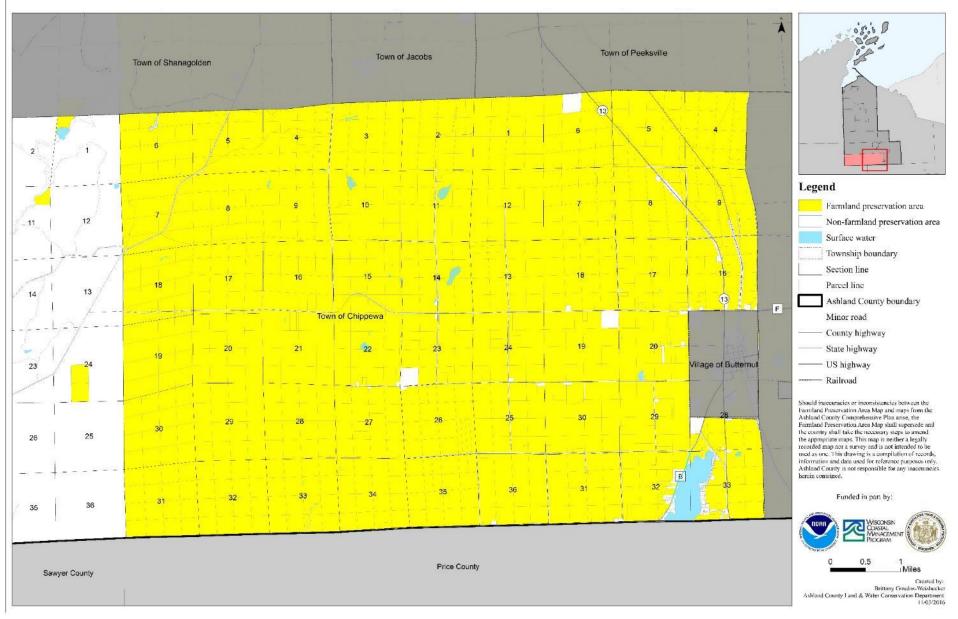
Appendix 3-H: Farmland Preservation Area – Town of Ashland (South)



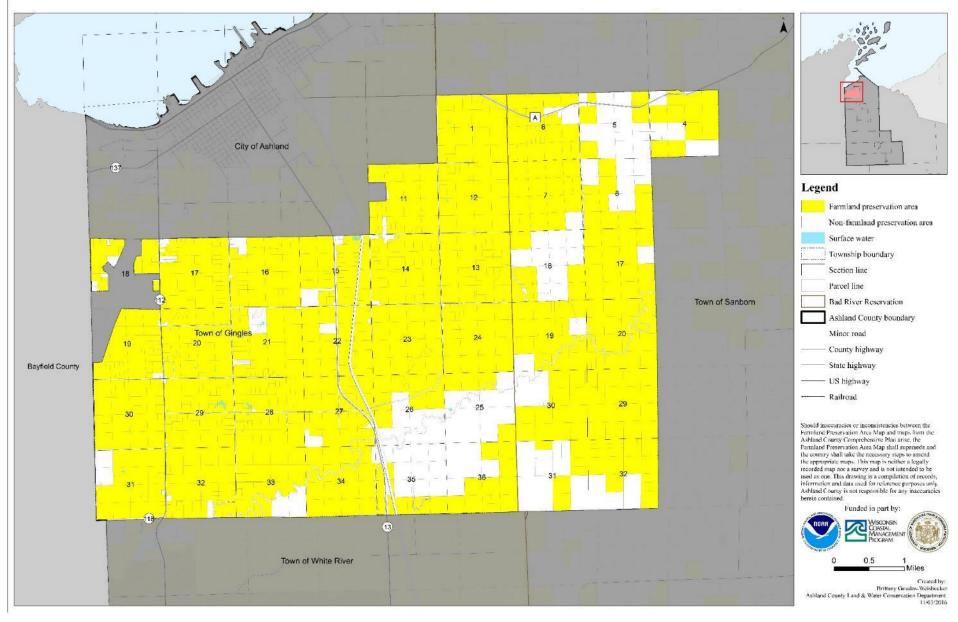
Appendix 3-H: Farmland Preservation Area – **Town of Chippewa (West)**



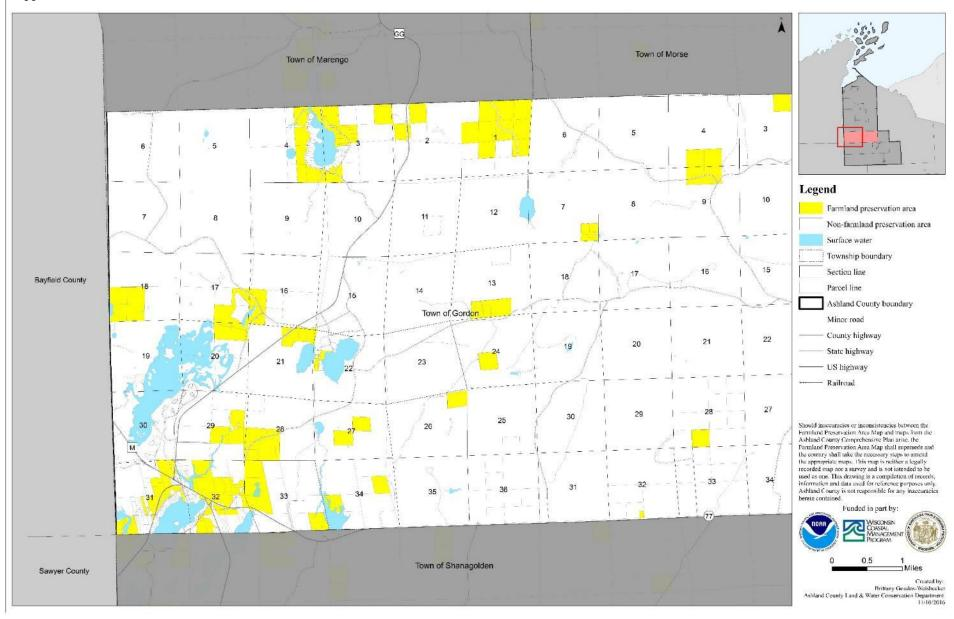
Appendix 3-H: Farmland Preservation Area – Town of Chippewa (East)



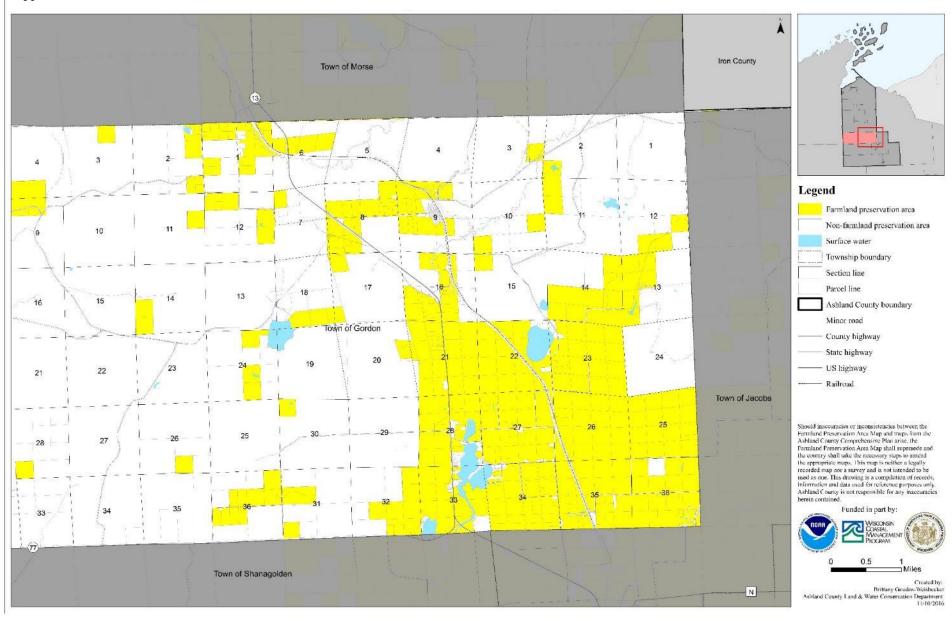
Appendix 3-H: Farmland Preservation Area – **Town of Gingles**



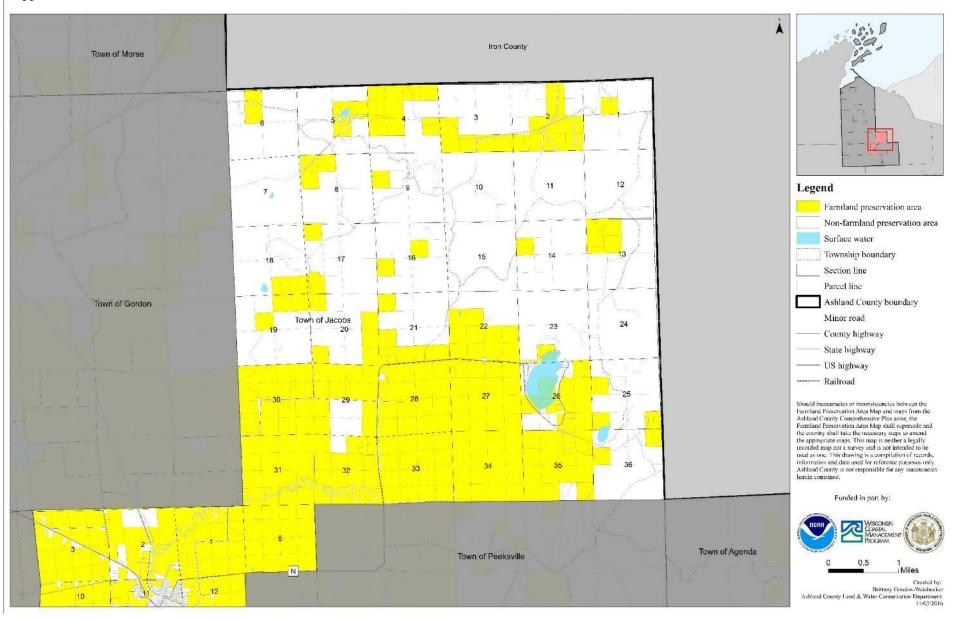
Appendix 3-H: Farmland Preservation Area – **Town of Gordon (West)**



Appendix 3-H: Farmland Preservation Area – Town of Gordon (East)



Appendix 3-H: Farmland Preservation Area – **Town of Jacobs (North)**



Appendix 3-H: Farmland Preservation Area – Town of Jacobs (South) Town of Gordon N Legend Farmland preservation area Non-farmland preservation area Surface water Township boundary Section line Parcel line Town of Peeksville Ashland County boundary Town of Shanagolden Minor road County highway State highway US highway ----- Railroad Should inaccuracies or inconsistencies between the Should maceurage or meonsteamers of average to Farmland Preservation Area Map and maps from the Ashland County Comprehensive Plan arise, the Farmland Preservation Area Map shall supersede and the country shall take the necessary steps to amend the appropriate maps. This map is neither a legally recorded map nor a survey and is not intended to be used as one. This drawing is a compilation of records, information and data used for reference purposes only. Ashland County is not responsible for any inaccuracies Funded in part by: Town of Agenda Town of Chippewa Created by: Brittany Goudos-Weisbecker

Ashland County I and & Water Conservation Department 11/03/2016

Appendix 3-H: Farmland Preservation Area – Town of LaPointe and Apostle Islands (Northwest) 11 👗 15 13 16 23 22 21 Legend 20 Farmland preservation area 23 22 21 20 Non-farmland preservation area 26 Surface water 27 Township boundary Section line 30 27 26 25 28 30 Parcel line 35 34 Ashland County boundary 33 Minor road 31 County highway 35 34 31 State highway 2 US highway Railroad Should inaccuracies or inconsistencies between the Familiard Preservation Area Map and maps from the Ashland County Comprehensive Plan arise, the Farmland Preservation Area Map shall supersede and the country shall take the accessary steps to mixed the appropriate maps. This map is neither a legally as recorded map nor a survey and is not intended to be used as one. This drawing is a compilation of records, information and data used for reference purposes only. Ashland County is not responsible for any inaccuracies berein contained.

13

Funded in part by:

Ashland County Land & Water Conservation Department 11/10/2016

Created by: Brittany Goudos-Weisheeker

1 14

15

16

10

14

17

20

Rayfield County

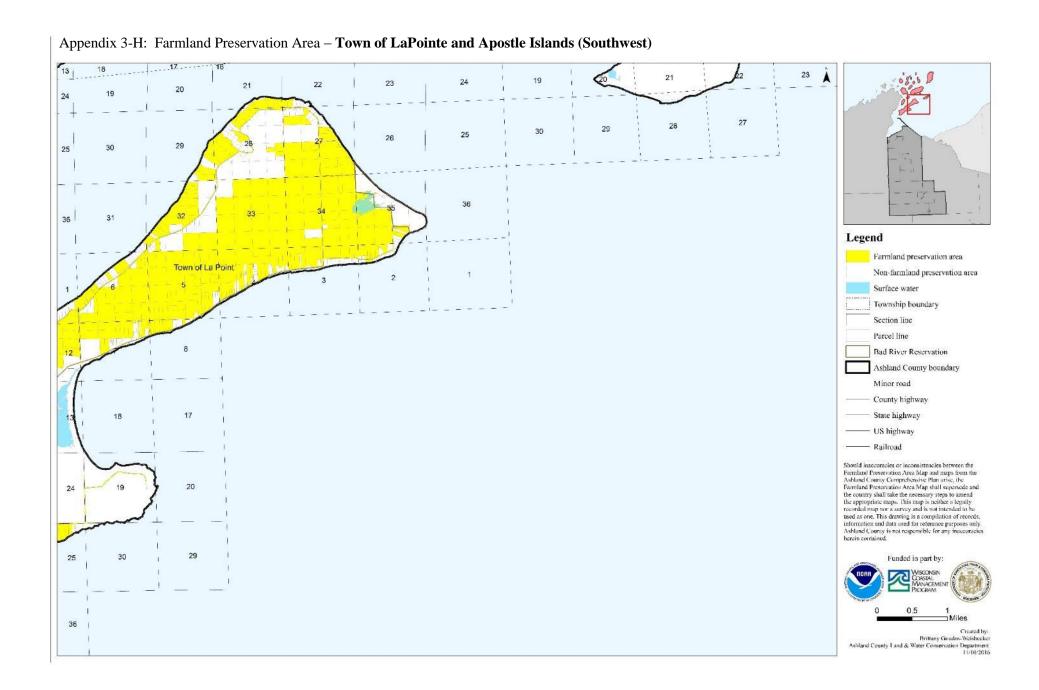
Appendix 3-H: Farmland Preservation Area – Town of LaPointe and Apostle Islands (Northeast) Legend Farmland preservation area Non-farmland preservation area Surface water Township boundary Section line Parcel line Ashland County boundary Minor road County highway State highway - US highway - Railroad Should inaccuracies or inconsistencies between the Should inaccurates or inconsistencies between the learning the preservation Area Map and maps from the Ashland County Comprehensive Plan arise, the Farmland Preservation Area Map shall supersede and the country shall take the necessary steps to amend the appropriate maps. This map is neither a legally recorded map nor a survey and is not intended to the recorded map not a survey and is not intended to ne used as one. This drawing is a compilation of records, information and data used for reference purposes only. Ashland County is not responsible for any inaccuracies berein contained. Funded in part by: Brittany Goudos-Weisheeker Ashland County Land & Water Conservation Department 11/10/2016

Appendix 3-H: Farmland Preservation Area – Town of LaPointe and Apostle Islands (Midwest) Legend Township boundary Minor road County highway State highway US highway Section line Parcel line Ashland County boundary Railroad Surface water Non-farmland preservation area Farmland preservation area Should inaccuracies or inconsistencies between the Farmland Preservation Area Map and maps from the Bayfield County Ashland County Comprehensive Plan arise, the Farmland Preservation Area Map shall supersede and the country shall take the necessary steps to amend the appropriate maps. This map is neither a legally recorded map nor a survey and is not intended to be used as one. This drawing is a compilation of records, information and data used for reference purposes only. Ashland County is not responsible for any inaccuracies berein contained. Funded in part by: Town of La Point Created by: Brittany Goudos-Weisheeker Ashland County Land & Water Conservation Department 11/10/2016

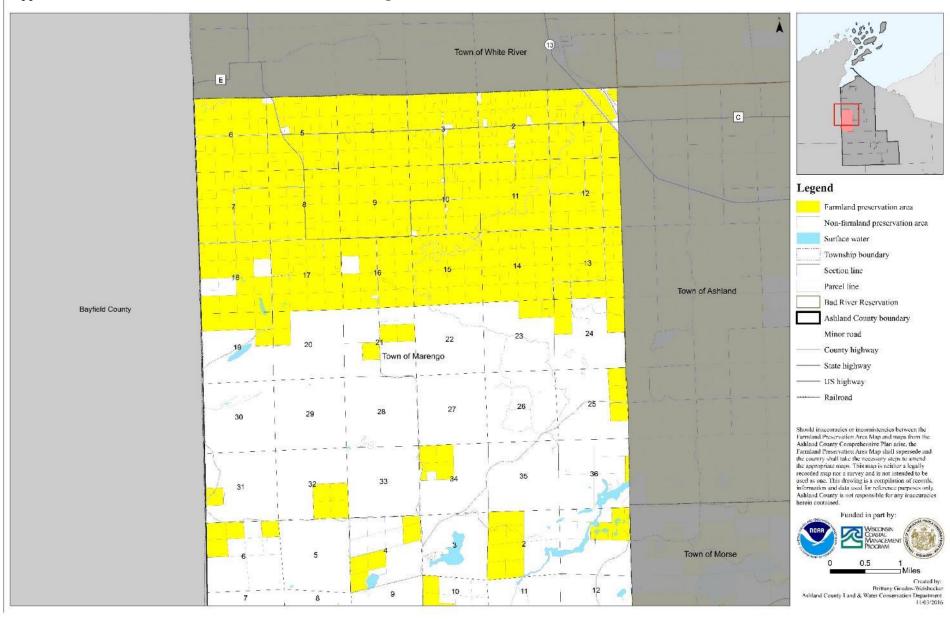
Appendix 3-H: Farmland Preservation Area – Town of LaPointe and Apostle Islands (Mideast) Legend Farmland preservation area Non-farmland preservation area Surface water Township boundary Section line Parcel line Bad River Reservation Ashland County boundary Minor road County highway State highway - US highway - Raifroad Should inaccuracies or inconsistencies between the Farmland Preservation Area Map and maps from the Asland County Comprehensive Plan artse, the Farmland Preservation Area Map shall supersede and the country shall take the necessary stops to amend the appropriate maps. This map is notifier a legally recorded map nor a survey and is not intended to be used as one. This drawing is a compilation of records, information and data used for reference purposes only. Ashland County is not responsible for any inaccuracies berein contained. Funded in part by: Town of La Point Created by: Brittany Goudos-Weisheeker Ashland County Land & Water Conservation Department 11/10/2016

32 33 Bayfield County 10 Legend Farmland preservation area 17 16 Non-farmland preservation area 17 Surface water Town of La Point Township boundary Section line 20 Parcel line 24 20 Bad River Reservation Ashland County boundary Minor road County highway 25 29 State highway - US highway --- Railroad Should inaccuracies or inconsistencies between the Farmland Preservation Area Map and maps from the Ashland County Comprehensive Plan arise, the Farmland Preservation Area Map shall supersede and 31 the country shall take the necessary steps to amend the appropriate maps. This map is neither a legally recorded map nor a survey and is not intended to be used as one. This drawing is a compilation of records, information and data used for reference purposes only. Ashland County is not responsible for any inaccuracies Funded in part by: Created by: Brittany Goudos-Weisheeker Ashland County Land & Water Conservation Department 11/10/2016

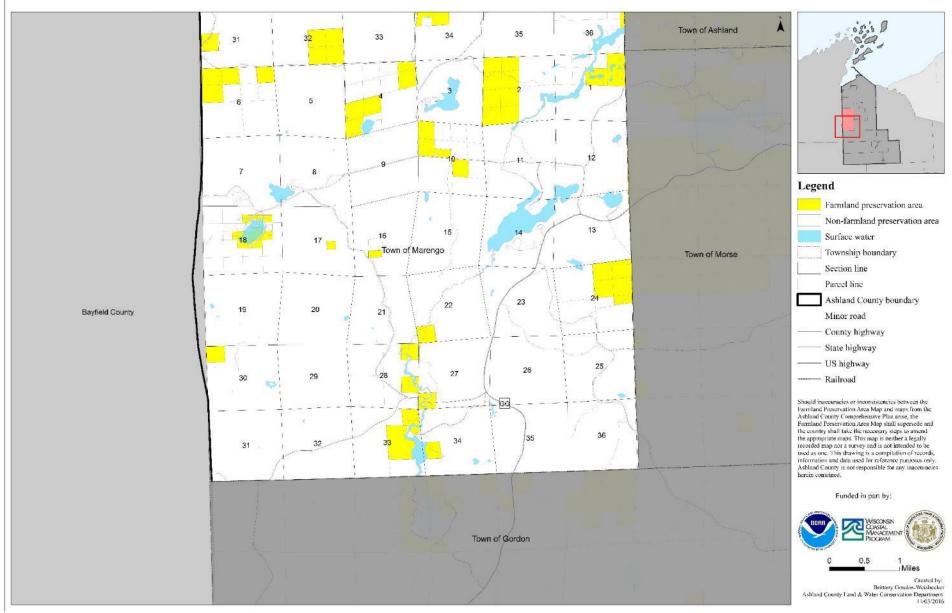
Appendix 3-H: Farmland Preservation Area – Town of LaPointe and Apostle Islands (Southwest)



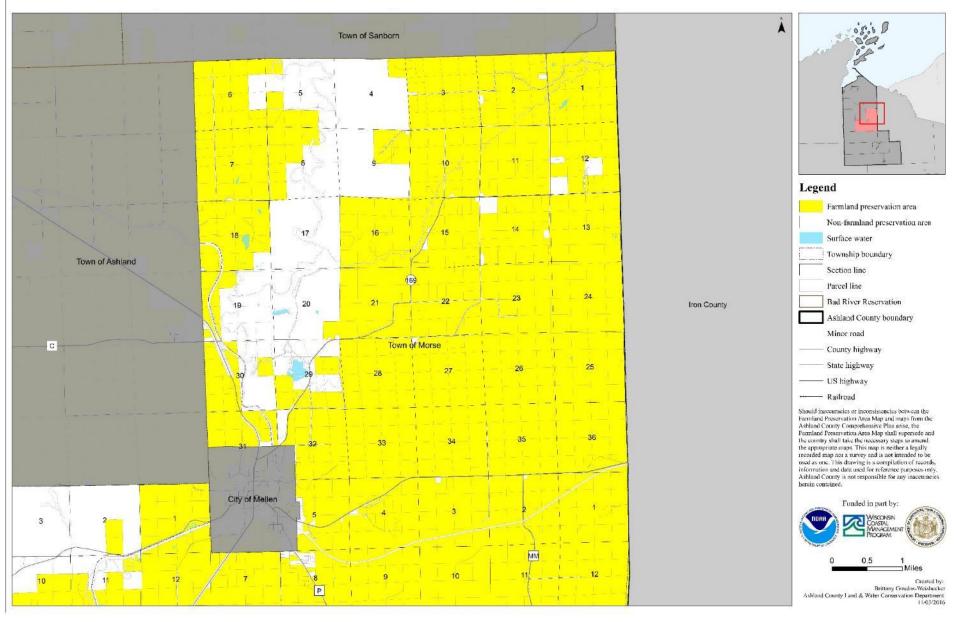
Appendix 3-H: Farmland Preservation Area – **Town of Marengo (North)**



Appendix 3-H: Farmland Preservation Area – **Town of Marengo (South)**



Appendix 3-H: Farmland Preservation Area – **Town of Morse (Northeast)**



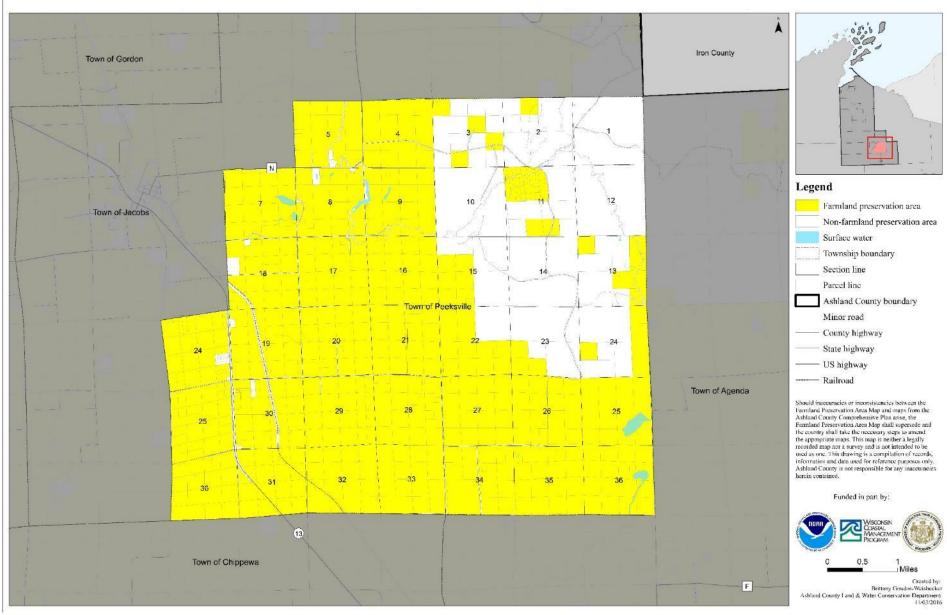
Town of Ashland 33 City of Mellen Legend Farmland preservation area Non-farmland preservation area Surface water Township boundary Section line Town of Marengo Parcel line Town of Morse Ashland County boundary Minor road County highway 21 State highway - US highway Railroad Should inaccuracies or inconsistencies between the Farmland Preservation Area Map and maps from the 26 27 28 Ashland County Comprehensive Plan arise, the Farmland Preservation Area Map shall supersede and the country shall take the necessary steps to amend the appropriate maps. This map is neither a legally recorded map nor a survey and is not intended to be used as one. This drawing is a compilation of records, GC information and data used for reference purposes only. Ashland County is not responsible for any inaccuracies berein contained. 35 31 Funded in part by: Town of Gordon Created by: Brittany Goudos-Weisbecker Ashland County Land & Water Conservation Department 11/03/2016

Appendix 3-H: Farmland Preservation Area – Town of Morse (Southwest)

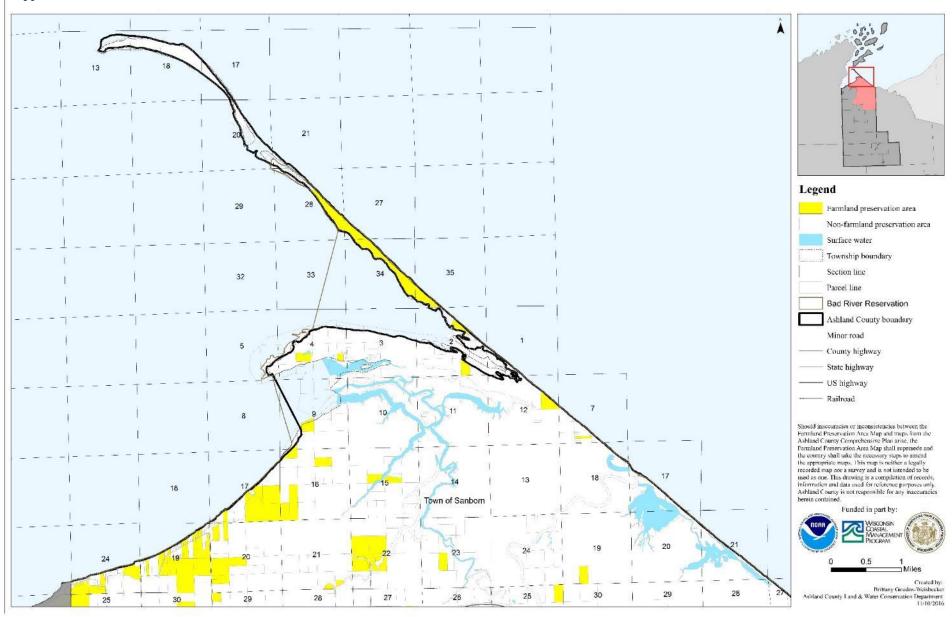
Appendix 3-H: Farmland Preservation Area – **Town of Morse (Southeast)** Town of Ashland City of Mellen 3 Legend Farmland preservation area Non-farmland preservation area Surface water Township boundary Iron County Section line Town of Morse Parcel line 15 Ashland County boundary Minor road County highway State highway 22 US highway Railroad Should inaccuracies or inconsistencies between the Farmland Preservation Area Map and maps from the Ashland County Comprehensive Plan arise, the Farmland Preservation Area Map shall supersede and 27 the country shall take the necessary steps to amend the appropriate maps. This map is neither a legally recorded map nor a survey and is not intended to be used as one. This drawing is a compilation of records, information and data used for reference purposes only. Ashland County is not responsible for any maccuracies 35

Funded in part by: 35 34 Town of Jacobs Town of Gordon Created by: Brittany Goudos-Weishecker Ashland County Land & Water Conservation Department 11/03/2016

Appendix 3-H: Farmland Preservation Area – **Town of Peeksville**

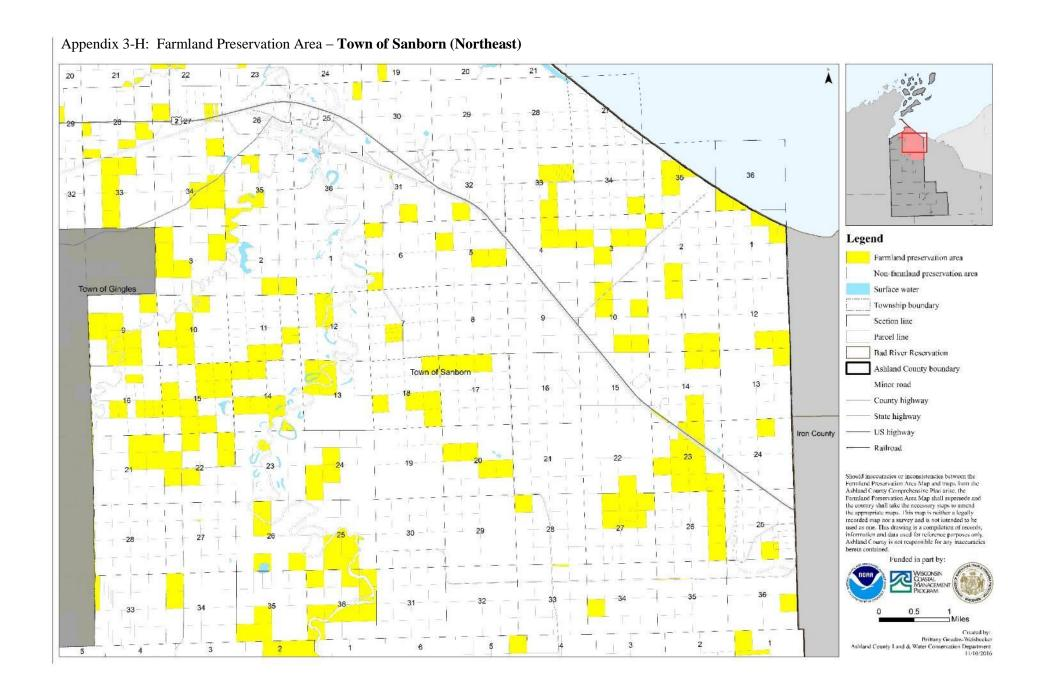


Appendix 3-H: Farmland Preservation Area – **Town of Sanborn (North)**



Appendix 3-H: Farmland Preservation Area – Town of Sanborn (Northwest) 32 12 Legend 18 Farmland preservation area Non-farmland preservation area Surface water Township boundary Section line Parcel line Bad River Reservation Ashland County boundary Minor road County highway Town of Sanborn State highway - US highway - Railroad City of Ashland Should inaccuracies or inconsistencies between the Farmhard Preservation Area Map and maps from the Ashland County Comprehensive Plan arise, the Farmland Preservation Area Map shall supersede and the country shall take the necessary steps to amend the appropriate maps. This map is neither a legally recorded map nor a survey and is not intended to be A used as one. This drawing is a compilation of records, information and data used for reference purposes only. Ashland County is not responsible for any inaccuracies Funded in part by: Town of Gingles Created by: Brittany Goudos-Weisheeker Ashland County Land & Water Conservation Department 11/10/2016

25



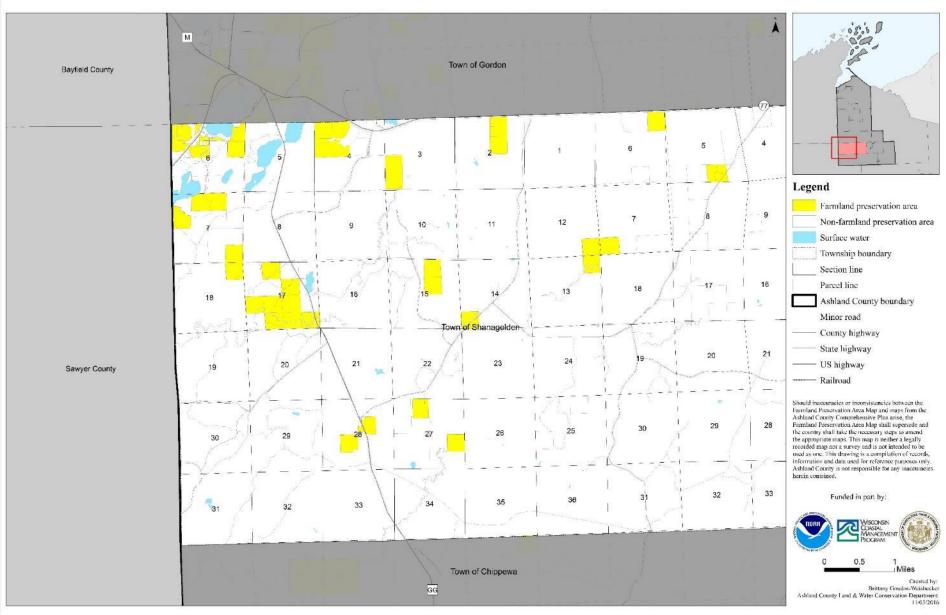
Appendix 3-H: Farmland Preservation Area – Town of Sanborn (Southwest) 27 29 Town of Gingles 34 Legend Farmland preservation area Non-farmland preservation area Surface water 10 Township boundary Town of Sanborn Section line Parcel line Bad River Reservation 15 Ashland County boundary Minor road County highway State highway - US highway - Railroad Should inaccuracies or inconsistencies between the Farmland Preservation Area Map and maps from the Ashland County Comprehensive Plan arise, the Farmland Preservation Area Map shall supersede and 30 the country shall take the necessary steps to amend the appropriate maps. This map is neither a legally recorded map nor a survey and is not intended to be Town of White River used as one. This drawing is a compilation of records, information and data used for reference purposes only. Ashland County is not responsible for any inaccuracies Town of Ashland Funded in part by: Town of Morse Created by: Town of Marengo Brittany Goudos-Weisheeker Ashland County Land & Water Conservation Department 11/10/2016

27

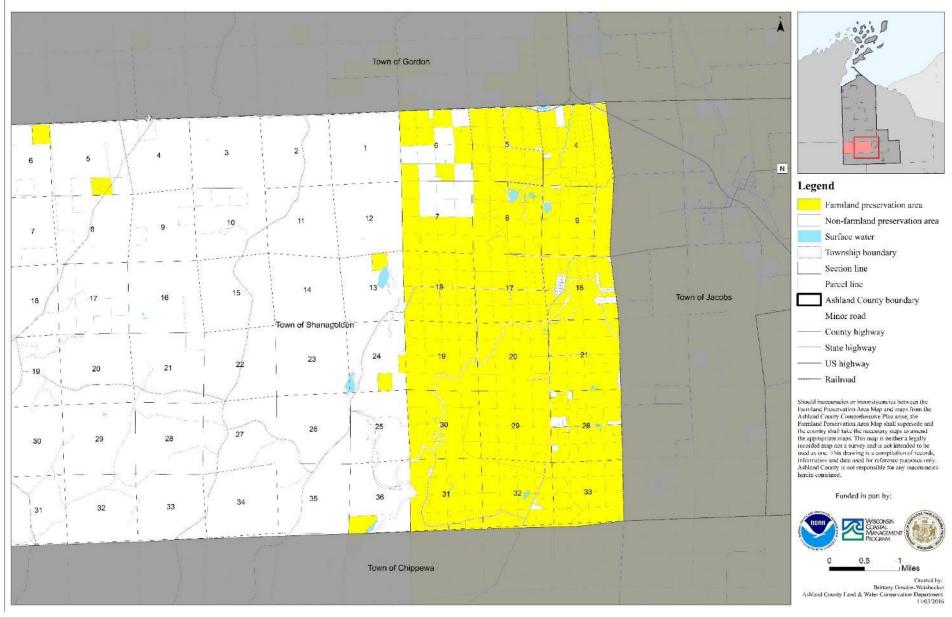
Appendix 3-H: Farmland Preservation Area – **Town of Sanborn (Southeast)** 26 27 27 Legend Farmland preservation area Non-farmland preservation area Surface water 10 Township boundary Section line _Town of Sanborn Parcel line Bad River Reservation Iron County Ashland County boundary Minor road County highway State highway - US highway 19 ---- Raifroad Should inaccuracies or inconsistencies between the Farmhard Preservation Area Map and maps, from the Ashland County Comprehensive Plan arise, the Farmlard Preservation Area Map shall supersede and the country shall take the necessary steps to amend the appropriate maps. This map is neither a legally recorded map nor a survey and is not intended to be used as one. This drawing is a compilation of records, information and data used for reference purposes only. Ashland County is not responsible for any inaccuracies Town of Ashland Funded in part by: Town of Morse Created by: 1169 Brittany Goudos-Weisheeker Ashland County Land & Water Conservation Department 11/10/2016

28

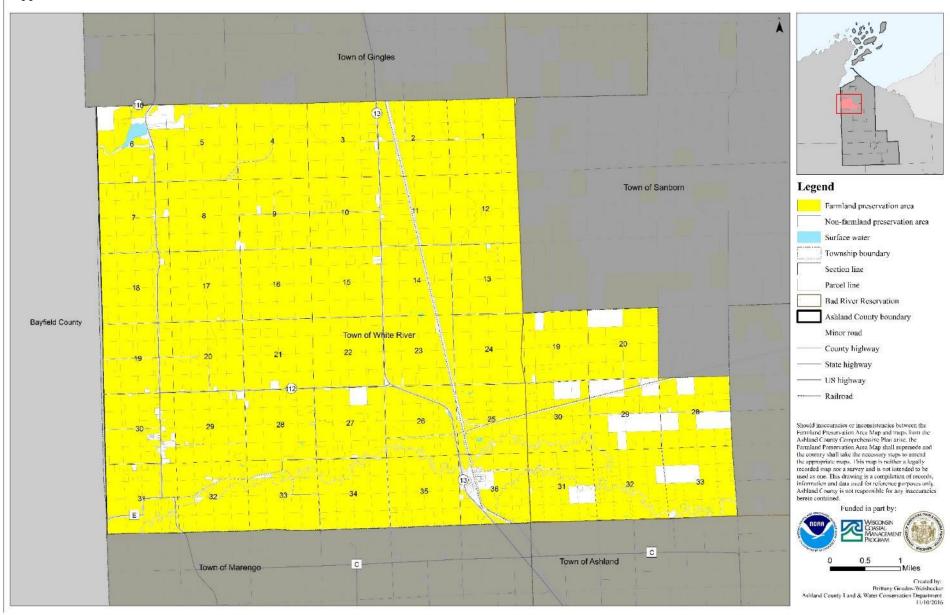
Appendix 3-H: Farmland Preservation Area – Town of Shanagolden (West)



Appendix 3-H: Farmland Preservation Area – **Town of Shanagolden (East)**



Appendix 3-H: Farmland Preservation Area – Town of White River



Appendix 3-H: Farmland Preservation Area – City Ashland 23 Town of Sanborn Legend Farmland preservation area 31 Non-farmland preservation area Surface water Township boundary Section line A Parcel line Bad River Reservation City of Ashland Ashland County boundary Bayfield County Minor road County highway State highway - US highway — Railroad Should inaccuracies or inconsistencies between the Farmland Preservation Area Map and maps from the Ashland County Comprehensive Plan arise, the Farmland Preservation Area Map shall supersiced and the country shall take the necessary steps to amend the country shall take the necessary steps to amend the superposition time. When the public benefits to the country shall take the necessary steps to amend the superposition time. the country shall take the necessary steps to amend the appropriate maps. This map is notifice a legally recorded map nor a survey and is not intended to be used as one. This drawing is a compilation of eccode, information and data used for reterence purposes only. Ashland County is not responsible for any inaccuracies benin contained.

Town of Gingles

Funded in part by:

Ashland County Land & Water Conservation Department 11/10/2016

Created by: Brittany Goudos-Weisheeker

Appendix 3-H: Farmland Preservation Area – City of Mellen



Appendix 3-H: Farmland Preservation Area – Village of Butternut

